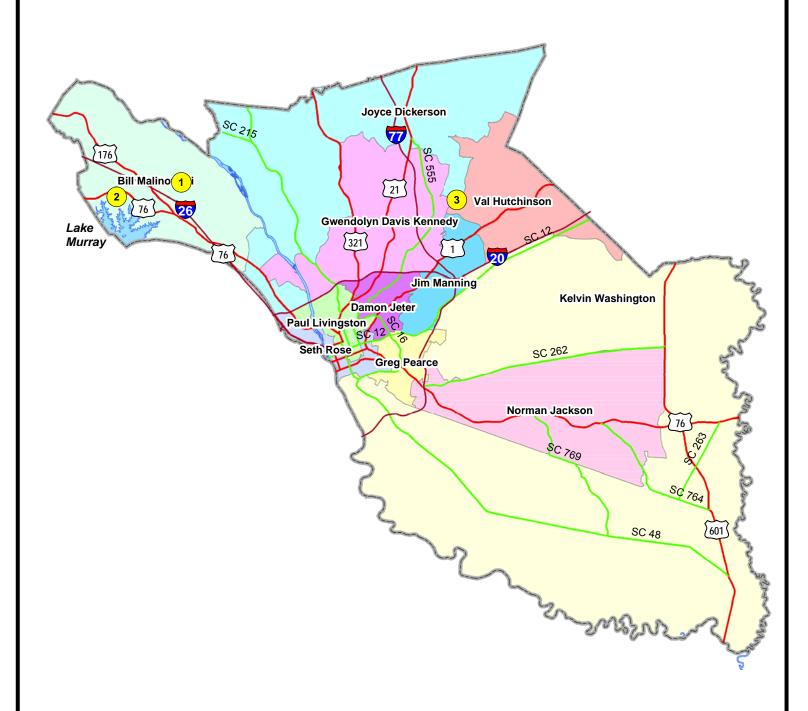
RICHLAND COUNTY PLANNING COMMISSION



JANUARY 9, 2012

RICHLAND COUNTY PLANNING COMMISSION JANUARY 9, 2011



1. 12-01 MA Lexington County Health Serv. Dist. Inc. 03500-04-37 Old Tamah Rd.	
	Malinowski
2. 12-02 MA E. Randall Mosteller 01511-01-07 Hwy 76/Dutch Fork Rd. I	Malinowski
3. 12-03 MA Suneetha Marthala 20281-01-33 2233 Clemson Rd.	Kennedy

RICHLAND COUNTY PLANNING COMMISSION

Monday, January 9, 2012 Agenda 1:00 PM 2020 Hampton Street 2nd Floor, Council Chambers

STAFF	Amelia R. Linder, Esq	eputy Planning Director/Zoning Administrator Attorney Planning Services Manager
PUBLIC	MEETING CALL TO ORDE	R Patrick Palmer, Chairman
PUBLIC	NOTICE ANNOUNCEMENT	-
ELECTIC	N OF OFFICERS	
DDECEN	TATION OF MINISTES FOR	ADDDOVAL

AGENDA AMENDMENTS

ROAD NAME APPROVALS

MAP AMENDMENTS

MAP AMENDMENTS

Case #12-01 MA
 Lexington County Health Services District, Inc.
 Kevin Stanley
 RU to 0I (3.5 acres)
 Old Tamah Rd.
 TMS# 03500-04-37
 Page 1

December 2011 minutes

2. Case #12-02 MA
E. Randall Mosteller
RU to GC (0.40 acres)
Hwy. 76/Dutch Fork Rd.
TMS# 01511-01-07
Page 7

Case #12-03 MA
 Peter & Debra Giglotti
 Novella Taylor
 RU to NC (1.95 acres)
 2233 Clemson Rd.
 TMS# 20281-01-33
 Page 13

TEXT AMENDMENTS

- 1. AN ORDINANCE AMENDING THE RICHLAND COUNTY CODE OF ORDINANCES; CHAPTER 26, LAND DEVELOPMENT; ARTICLE V, ZONING DISTRICTS AND DISTRICT STANDARDS; SECTION 26-131, TABLE OF AREA, YARD, AND HEIGHT REQUIREMENTS; SO AS TO CORRECT REFERENCED SECTION NUMBERS. Page 19
- 2. AN ORDINANCE AMENDING THE RICHLAND COUNTY CODE OF ORDINANCES, SO AS TO PERMIT GROUP HOMES (10-15) IN THE RU (RURAL DISTRICT), RM-HD (RESIDENTIAL, MULTI-FAMILY - HIGH DENSITY DISTRICT), NC (NEIGHBORHOOD COMMERCIAL DISTRICT), RC (RURAL COMMERCIAL DISTRICT), OI (OFFICE AND INSTITUTIONAL DISTRICT) AND GC (GENERAL COMMERCIAL DISTRICT) WITH SPECIAL REQUIREMENTS. Page 21
- 3. AN ORDINANCE AMENDING CHAPTER 26, LAND DEVELOPMENT; SO AS TO PERMIT "REPAIR AND MAINTENANCE SERVICES, AUTOMOBILE, MAJOR" IN THE GC (GENERAL COMMERCIAL DISTRICT), WITH SPECIAL REQUIREMENTS. Page 31

OTHER BUSINESS

ADJOURNMENT



<u> Planning & Development Services Department</u>

2020 Hampton Street, 1st Floor • Columbia, South Carolina 29204-1002 Post Office Box 192 • Columbia, South Carolina 29202-0192

TO: Planning Commission Members; Interested Parties

FROM: Alfreda W. Tindal, E9-1-1 Addressing Coordinator

DATE: December 19, 2011

SUBJECT: Street Name(s) Approval

Pursuant Section 6-29-1200 (A), SC Code of Laws requires the Planning Commission to approve street names. Specifically, states "... A local planning commission created under the provisions of this chapter shall, by proper certificate, approve and authorize the name of a street or road laid out within the territory over which the commission has jurisdiction..."

The proposed street/road/subdivision name(s) listed below has/ have been reviewed and meet(s) the Enhanced 9-1-1 emergency road/subdivision naming requirements.

Action Requested

The Addressing Coordinator recommends the Commission give final approval of the road name(s) listed below. Unless specifically stated, the street name suffix (es) is/ are added after receipt of the subdivision lot layout.

PROPOSED NAMES	PETITIONER/ INITIATOR	LOCATION	PROPERTY TMS#	COUNCIL DISTRICT
 Misty Lane Hollow Oak Lane Catkin Lane Peach Creek Drive Walnut Hill Ln 	Doug Van Schaik	Proposed Creek Villas Townhomes Between Hard Scrabble and Bud Keef Roads	R20500-03-14	Joyce Dickerson (2)



Richland County Planning & Development Services Department

Map Amendment Staff Report

PC MEETING DATE: January 9, 2012

RC PROJECT: 12-01 MA APPLICANT: Kevin Stanley

PROPERTY OWNER: Lexington County Health Service District, Inc.

LOCATION: Old Tamah Road

TAX MAP NUMBER: 03500-04-37

ACREAGE: 3.5
EXISTING ZONING: RU
PROPOSED ZONING: OI

PC SIGN POSTING: December 9, 2011

Staff Recommendation

Disapproval

Background /Zoning History

The current zoning, Rural District (RU), reflects the original zoning as adopted September 7, 1977.

The parcel contains two hundred and fifty (250) feet of frontage on Old Tamah Road.

Summary

The Office and Institutional District (OI) is intended to accommodate office, institutional, and certain types of residential uses in an area whose characteristics are neither general commercial nor exclusively residential in nature. Certain related structures and uses required to serve the needs of the area are permitted outright or are permitted as special exceptions subject to restrictions and requirements.

No minimum lot area, except as determined by DHEC. The maximum allowed density for residential uses is sixteen (16) dwelling units per acre.

- The gross density for this site is approximately: 56 dwelling units
- The net density for this site is approximately: 39 dwelling units

Direction	Existing Zoning	Use
North:	RU	Undeveloped
South:	RU/RU	Residence/ Dentist Office
East:	RU	Dutch Fork Middle and Dutch Fork High Schools
West:	RU	Residence

Plans & Policies

The <u>2009 Richland County Comprehensive Plan "Future Land Use Map"</u> designates this area as **Suburban** in the **North West Planning Area**.

North West Area

<u>Objective</u>: Commercial/Office activities should be located at traffic junctions or areas where existing commercial and office uses are located. These uses should not encroach on established residential areas.

<u>Non-Compliance</u>: There is an ex isting nonconforming dentist office south of the subject property. The dentist office was established under the previous land development code by special exception in the Rural District (RU). Currently the surrounding area is zoned rural, primarily utilized as residential and the site is not located at a traffic junction.

Traffic Impact

The 2010 SCDOT traffic count (Station # 573) located east of the subject parcel on Old Tamah Road identifies 2,800 Average Daily Trips (ADT's). Old Tamah Road is classified as a two lane undivided Collector, maintained by SCDOT with a design capacity of 8,600 ADT's. Old Tamah Road is currently operating at Level of Service (LOS) "A".

There are no planned or programmed improvements for this section of Old Tamah Road.

Conclusion

The subject parcel is wooded and undeveloped. The property has mild slopes and is heavily vegetated. The surrounding area is characterized by scattered larger lot residential parcels, farm and pastureland, developed subdivisions, such as Ridgecreek and Kingston Village, as well as institutional uses such as Dutch Fork Middle and Dutch Fork High school. The parcel is contiguous to a Rural District (RU) zoned parcel which contains an office use. A dental office which was established with a S pecial Exception (99-137SE) under the previous Land Development Code is presently allowed to operate as a legal non-conforming use. West of the subject parcel are a number of RU parcels that contain residential uses. There is also a (Residential Single-family Medium Density District) RS-MD zoned subdivision (Kingston Village, case number 06-58MA Ordinance No. 117-06HR) with less than fifty lots, located twelve hundred and twenty three (1223) feet west of the subject parcel on Old Tamah Road.

The Office and Institutional District (OI) permits certain uses outright, such as residential, recreational, institutional, educational, civic, business and professional services, and retail trade and food services.

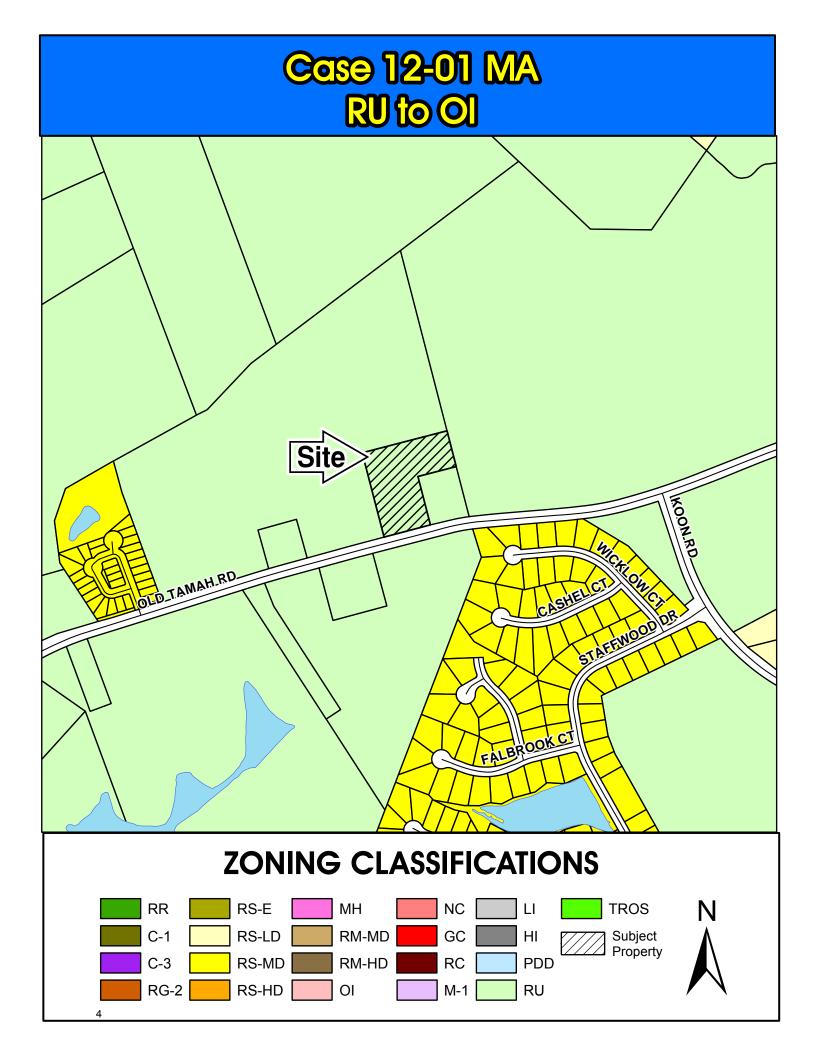
Water service would be provided by the City of Columbia and sewer service would be provided by Richland County. There is a fire hydrant located on site along Old Tamah Road. The Dutch Fork/Ballentine fire station (station number 20) is located on Broad River Road, approximately 1.83 miles south west of the subject parcel.

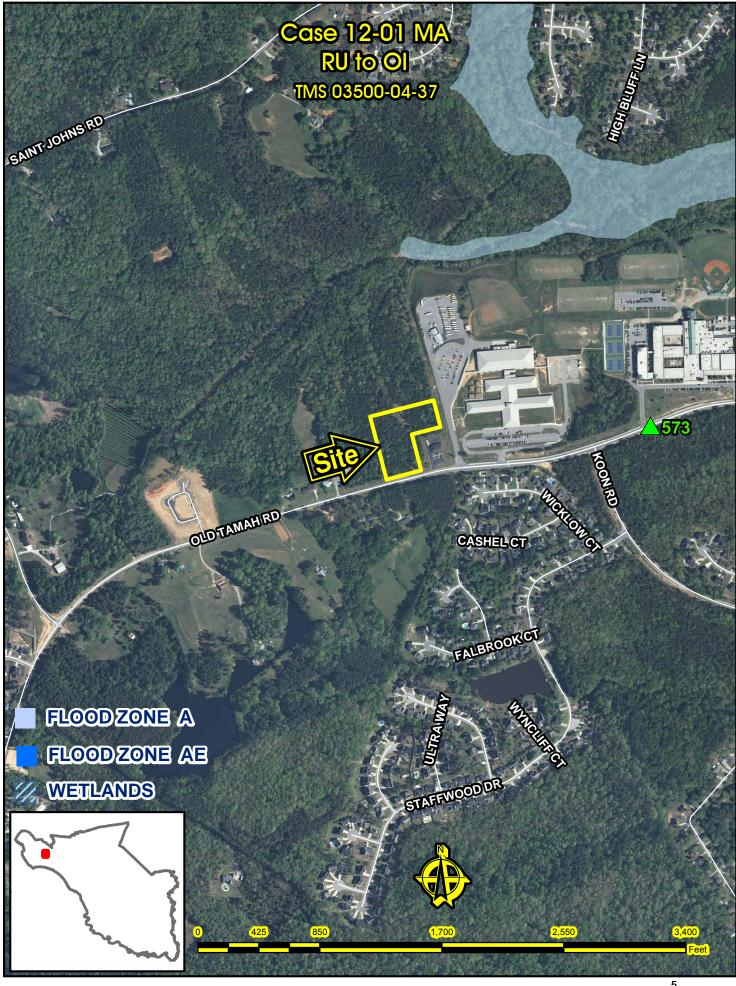
Based upon the residential zonings and land uses in the vicinity, as well as the lack of compatibility to the Comprehensive Plan recommendation for Office and Institutional uses, the staff does not support the rezoning request.

The proposed Zoning Map Amendment is not in compliance with the Comprehensive Plan and as such the Planning Staff recommends **Disapproval** of this map amendment.

Zoning Public Hearing Date

January 24, 2011





CASE 12-01 MA From RU to OI

TMS# 03500-04-37

Old Tamah Road







Richland County Planning & Development Services Department

Map Amendment Staff Report

PC MEETING DATE: January 9, 2011

RC PROJECT: 12-02 MA

APPLICANT: Randall Mosteller PROPERTY OWNER: Mr. and Mrs. Mosteller

LOCATION: 2140 Dutch Fork Road

TAX MAP NUMBER: 01511-01-07

ACREAGE: .40
EXISTING ZONING: RU
PROPOSED ZONING: GC

PC SIGN POSTING: December 9, 2011

Staff Recommendation

Approval

Background /Zoning History

The current zoning, Rural District (RU), reflects the original zoning as adopted September 7, 1977.

The parcel contains two hundred and thirty one (231) feet of frontage on Dutch Fork Road.

Summary

The General Commercial (GC) District is intended to accommodate a variety of commercial and non-residential uses characterized primarily by retail, office, and service establishments oriented primarily to major traffic arteries or extensive areas of predominantly commercial usage.

No minimum lot area, except as required by DHEC. The maximum allowed density for residential uses is sixteen (16) dwelling units per acre.

- The gross density for this site is approximately: 6 dwelling units
- The <u>net density</u> for this site is approximately: 4 dwelling units

Direction	Existing Zoning	Use
North:	RU	Undeveloped
South:	PDD	Heritage at Lowman
East:	GC	Barber shop and food store
West:	GC	Stanick Sheet Metal and Roofing

Plans & Policies

The <u>2009 Richland County Comprehensive Plan "Future Land Use Map"</u> designates this area as **Priority Investment Area** in the **North West Planning Area**.

North West Area

<u>Objective</u>: Commercial/Office activities should be located along arterial roads, traffic junctions, or areas where existing commercial and office uses are located.

<u>Compliance</u>: The subject property is located on a minor arterial road where contiguous properties, east and west, are zoned commercially and utilized as such.

Traffic Impact

The 2011 SCDOT traffic count (Station # 145) located east of the subject parcel on Dutch Fork Road identifies 20,100 Average Daily Trips (ADT's). Dutch Fork Road is classified as a two lane undivided Minor Arterial, maintained by SCDOT with a design capacity of 10,800 ADT's. Dutch Fork Road is currently operating at Level of Service (LOS) "F". It should be noted that the traffic count station is located 2.72 miles southeast of the subject parcel near the intersection of Bickley Road and Dutch Fork Road.

A 3.12 mile section of Dutch Fork Road from Twin Gates Road to Three Dog Road has been identified for road widening in the 2035 COATS cost constrained plan.

Conclusion

The subject parcel contains an existing commercial structure and is being utilized as a pet supply store. The surrounding area is characterized by commercial and institutional uses. The two parcels contiguous to the west of the subject parcel were rezoned to General Commercial District (GC) in 2007 (case number 07-46MA Ordinance No. 086-07HR) and are part of Stanick Sheet Metal and Roofing. To the east of the subject parcel are four General Commercial District (GC) zoned parcels that were rezoned from Rural District (RU) to General Commercial District in 2005 (case number 05-60MA Ordinance No. 040-05HR). The three General Commercial District (GC) parcels with frontage along Dutch Fork Road contain businesses. The parcel adjacent to the east of the subject parcel contains a barber shop and food store. Moving further east towards Mount Vernon Church Road, the parcels are currently being utilized by a Jet Ski repair shop and a vegetable stand. South of the subject parcel is the Heritage at Lowman, a r etirement/assisted living facility. The H eritage at Lowman was rezoned from Planned Development District (PDD) to Planned Development District (PDD) in 2006 (case 06-051MA Ordinance No.013-07HR).

The General Commercial District (GC) permits certain uses outright, such as residential, recreational, institutional, educational, civic, business and pr ofessional services, wholesale trade, transportation, information, warehousing, utilities, and retail trade and food services.

Water service would be provided by the City of Columbia and sewer service would be provided by Richland County. There is a fire hydrant located two hundred and sixty two (262) feet south of the property on Wartburg Drive. The Dutch Fork/Spring Hill fire station (station number 21) is located on Broad River Road, approximately 2.1 miles north of the subject parcel.

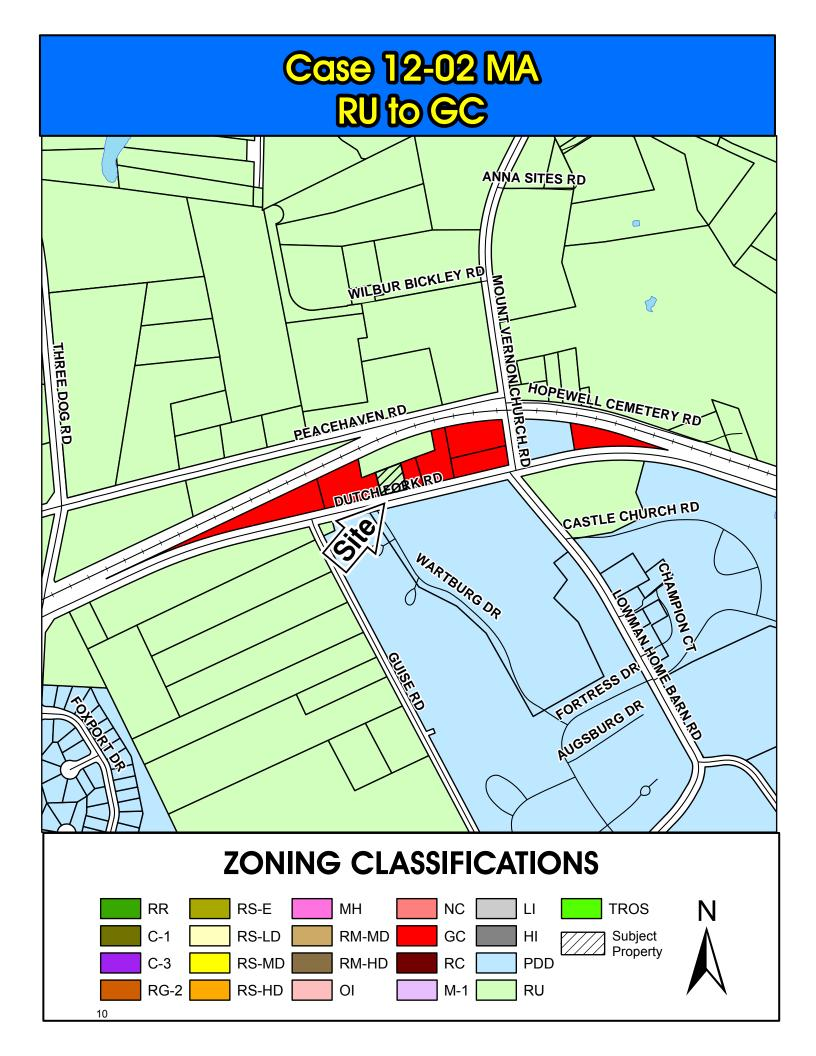
Based upon the mix of rural and institutional zoning classifications, the commercial uses in the vicinity, the availability of water and s ewer services, as well as the compatibility to the Comprehensive Plan recommendation for General Commercial uses, the staff is of the opinion

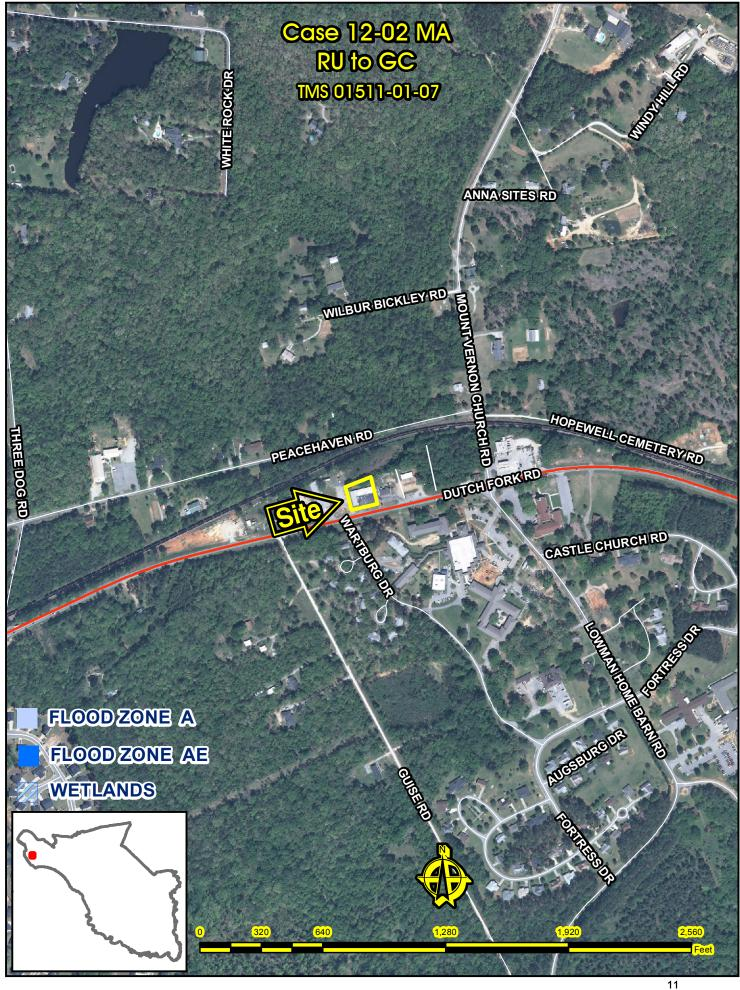
that the proposed map amendment would not negatively impact public services or traffic and can support the rezoning request.

The proposed Zoning Map Amendment is in compliance with the Comprehensive Plan and the Planning Staff recommends **Approval** of this map amendment.

Zoning Public Hearing Date

January 24, 2011





CASE 12-02 MA From RU to GC

TMS# 01511-01-07

Dutch Fork Road







Richland County Planning & Development Services Department

Map Amendment Staff Report

PC MEETING DATE: January 9, 2011

RC PROJECT: 12-03 MA
APPLICANT: Novella Taylor

PROPERTY OWNER: Peter and Debra Giglotti

LOCATION: 2233 Clemson Road

TAX MAP NUMBER: 20281-01-33

ACREAGE: 1.95
EXISTING ZONING: RU
PROPOSED ZONING: NC

PC SIGN POSTING: December 9, 2011

Staff Recommendation

Disapproval

Background /Zoning History

The current zoning, Rural District (RU), reflects the original zoning as adopted September 7, 1977.

The parcel contains one hundred and eighty two (182) feet of frontage on Clemson Road.

Summary

The Neighborhood Commercial District (NC) is intended to accommodate commercial and service uses oriented primarily to serving the needs of persons who live or work in nearby areas. This district is designed to be located within or adjacent to residential neighborhoods where large commercial uses are inappropriate, but where small neighborhood oriented business are useful and desired.

New structures in the Neighborhood Commercial District (NC) shall have a building footprint of not more than 6,000 square feet. The gross floor area of new structures shall not exceed 12,000 square feet. Existing structures shall not be expanded to exceed a footprint or gross floor area of 12,000 square feet.

Minimum lot area: no minimum lot area requirement except as required by DHEC. Maximum density: no more than eight (8) units per acre.

- The gross density for this site is approximately: 15 dwelling units
- The net density for this site is approximately: 10 dwelling units

Direction	Existing Zoning	Use
North:	RS-MD	Residence
South:	RU	Undeveloped and residential
East:	RU	Residence
West:	RU	Residence

Plans & Policies

The <u>2009 Richland County Comprehensive Plan "Future Land Use Map"</u> designates this area as **Suburban** in the **North East Planning Area**.

North East Area

<u>Objective</u>: Commercial/Office activities should be located at traffic junctions or areas where existing commercial and office uses are located. These uses should not encroach on established residential areas.

<u>Non-Compliance</u>: The staff is of the opinion that the proposed change in zoning is not appropriate at this time considering the mixture of residential and Institutional uses in the area. In the immediate area there are a number of residentially developed parcels, a place of worship, and an office development.

Traffic Impact

The 2010 SCDOT traffic count (Station # 440) located east of the subject parcel on Clemson Road identifies 25,000 Average Daily Trips (ADT's). Clemson Road is classified as a five lane undivided Minor Arterial, maintained by SCDOT with a design capacity of 24,800 ADT's. Clemson Road is currently operating at Level of Service (LOS) "C".

There are no planned or programmed improvements for this section of Clemson Road.

Conclusion

The subject parcel contains an existing, brick, residential structure surrounded in all four directions by other residential structures. Otherwise, the surrounding area is characterized by well-established, large-lot residential homes and commercial/office related uses further to the east and west located near the intersections of Hardscrabble Road and Barton Creek Court.. The parcel is located five hundred and forty (540) feet east of Planned Development District (PDD) zoned property which is currently being utilized as an office development (Palmetto Family Medicine). East of the subject parcel are a number of Neighborhood Commercial District (NC) parcels that were rezoned in 2007 (Ordinance No. 073-07HR). However, the Neighborhood Commercial parcels remain residential and have yet to be developed commercially. There is also a place of worship one hundred and ninety two (192) feet west of the subject parcel on Clemson Road.

The Neighborhood Commercial District (NC) permits certain uses outright, such as residential, recreational, institutional, educational, civic, business and professional services, and retail trade and food services.

Water and sewer service would be provided by the City of Columbia. There is one fire hydrant located one hundred and ninety two (192) feet west of the property on the north side of Clemson Road and one located two hundred and thirty eight (238) feet west of the property on the south side of Clemson Road. The Elders Pond fire station (station number 34) is located on Elders Pond Drive, approximately .8 miles northeast of the subject parcel.

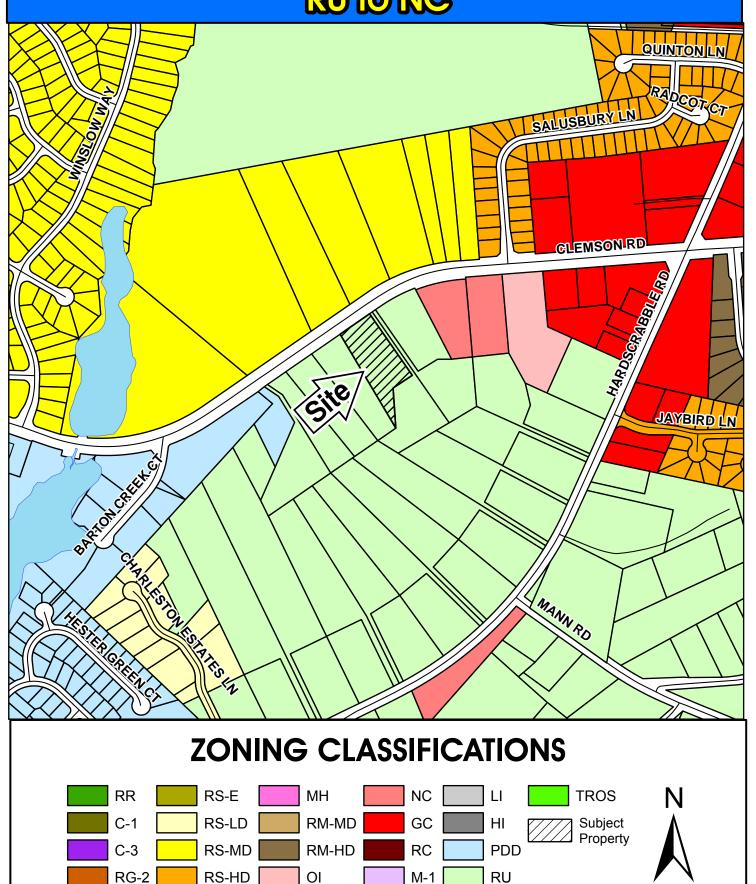
Staff is of the opinion that the proposed map amendment would have minimal negative impact on existing public facilities, other than transportation. Currently the level of service (LOS) on Clemson Road shows that it is operating at capacity. As the NC zoned parcels in the vicinity have yet to develop, rezoning additional parcels to this classification would be out of character with the remaining residential properties located mid-block between the intersections of Hardscrabble Road and Barton Creek Court. Staff cannot support the rezoning request based upon the existing residential zonings and the lack of existing commercial uses within the immediate vicinity.

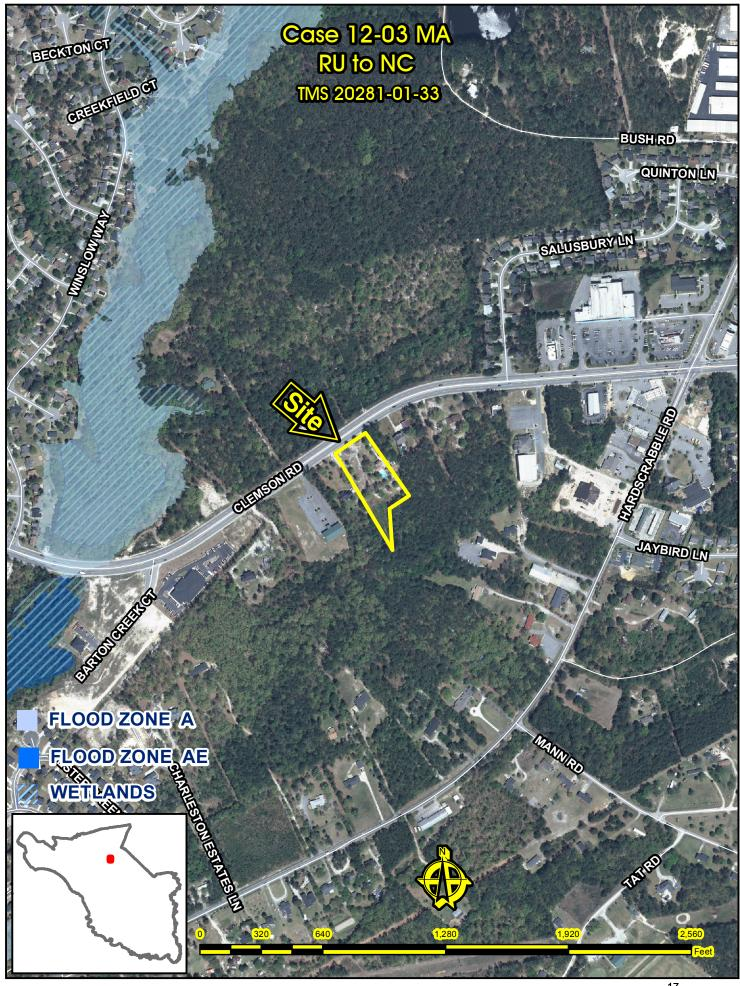
The proposed Zoning Map Amendment is not in compliance with the Comprehensive Plan and as a result the Planning Staff recommends **Disapproval** of this map amendment.

Zoning Public Hearing Date

January 24, 2011

Case 12-03 MA RU to NC






CASE 12-03 MA From RU to NC

TMS# 20281-01-23

Clemson Road





STATE OF SOUTH CAROLINA COUNTY COUNCIL FOR RICHLAND COUNTY ORDINANCE NO. –12HR

AN ORDINANCE AMENDING THE RICHLAND COUNTY CODE OF ORDINANCES; CHAPTER 26, LAND DEVELOPMENT; ARTICLE V, ZONING DISTRICTS AND DISTRICT STANDARDS; SECTION 26-131, TABLE OF AREA, YARD, AND HEIGHT REQUIREMENTS; SO AS TO CORRECT REFERENCED SECTION NUMBERS.

Pursuant to the authority granted by the Constitution and the General Assembly of the State of South Carolina, BE IT ENACTED BY THE RICHLAND COUNTY COUNCIL:

<u>SECTION I.</u> The Richland County Code of Ordinances, Chapter 26, Land Development; Article V, Zoning Districts and District Standards; Section 26-131, Table of Area, Yard, and Height Requirements; is hereby amended to read as follows:

Sec. 26-131. Table of Area, Yard, and Height Requirements.

- (a) General. The Table of Area, Yard, and Height Requirements, found in this section contains a listing of the principal development standards for the general use zoning districts. Standards are listed for minimum lot area, minimum lot width, structure size, setback, and height. Reference should be made to the specific use district regulations found in Sections 26-84 through 26-97 26-101 of this chapter for the complete listings of applicable development standards for each district. Standards for the PDD, and TC, RD, CRD, DBWP, and CC districts are not listed in this table since developments in these districts are regulated primarily through the development review process. Development within overlay districts, unless otherwise specified, generally adheres to the requirements for the underlying general use zoning district.
- (b) Table of area, yard, and height requirements. The table (Table 206-V-1) below lists the general dimensional and area requirements for the zoning districts set forth in this article. See also the subsections for each district for additional detailed dimensional and area requirements.

TABLE 26-V-1
TABLE OF AREA, YARD, AND HEIGHT REQUIREMENTS

DISTRICT	MININ LOT A (Squar Eac	REA e Feet	MAXIMUM DENSITY	MINIMUM LOT WIDTH (Feet)	MAXIMUM LOT COVERAGE/GFA	S	RINCIPA SETBACI ANDAR (Feet)	K	MAXIMUM HEIGHT (Feet)
	First	Add.				Front	Side	Rear	
	Unit	Unit							
TROS	None	None	None	None	None	25	20	20	45
RU	33,000	NA	1/Lot	120	None	40	20	50	45
RR	33,000	NA	1/ Lot	120	None	40	20	50	45
RS-E	20,000	NA	1/Lot	100	None	35	10	30	45
RS-LD	12,000	NA	1/Lot	75	None	25	See	20	45
							Sec.		
							26-		

							87 <u>89</u>		
RS-MD	8,500	NA	1/Lot	60	None	25	See	20	45
							Sec.		
							26- 88		
							<u>90</u>		
RS-HD	5,000	NA	1/Lot	50	None	25	See	20	45
							Sec.		
							26- 89		
							<u>91</u>		
MH	7,260	NA	6 Units/Acre	60	None	25	8	20	35
RM-MD	NA	NA	8 Units/Acre	50	None	25	7	20	45
RM-HD	NA	NA	16	50	None	25	7	20	See Sec. 26-
			Units/Acre						92 <u>94</u>
OI	NA	NA	16	See Sec. 26-	None	25	7	20	See Sec. 26-
			Units/Acre	92 <u>95</u>					93 <u>95</u>
NC	NA	NA	8 Units/Acre	None	See Sec. 26- 94 <u>96</u>	25	None	10	See Sec. 26-
									94 <u>96</u>
RC	22,000	NA	NA	50	See Sec. 26- 95 <u>97</u>	25	None	20	45
GC	NA	NA	16	None	None	25	None	10	See Sec. 26-
			Units/Acre						96 <u>98</u>
M-1	None	None	None	None	None	25	None	10	None
LI	None	None	None	None	None	25	None	10	None
HI	None	None	None	None	None	25	None	10	None

<u>SECTION II.</u> <u>Severability</u>. If any section, subsection, or clause of this ordinance shall be deemed to be unconstitutional or otherwise invalid, the validity of the remaining sections, subsections, and clauses shall not be affected thereby.

<u>SECTION III.</u> <u>Conflicting Ordinances Repealed</u>. All ordinances or parts of ordinances in conflict with the provisions of this ordinance are hereby repealed.

<u>SECTION IV.</u> <u>Effective Date</u>. This ordinance shall be enforced from and after _______, 2012.

	RICHLAND COUNTY COUNCIL
ATTEST THIS THE DAY	BY:Paul Livingston, Chair
OF, 2012.	
Michelle M. Onley Assistant Clerk of Council	
First Reading: Public Hearing:	

Second Reading: Third Reading:

MEMORANDUM

TO: Richland County Planning Commission Members

FROM: Amelia R. Linder, Esq.

DATE: December 5, 2011

RE: DHEC requirements for "Group Homes"

On December 5, 2011, I spoke to Mr. Daniel Skinner with DHEC's "Division of Health Facilities Construction". There are many variations on the issue of construction and size requirements depending on how the clientele and requisite services are classified, but it can generally be said that for "Assisted Living" facilities, the following size requirement must be minimally be met:

The minimum size for a structure is 4,500 gross square feet. However, the size of the structure would also have to meet Building Codes, and upon speaking to the County's Deputy Building Director/Building Official, Mr. Joe Webb, I was told that depending on the construction materials used, the maximum size allowed would be 7,000 square feet for Type 5 unprotected construction and could go all the way up to 26,000 square feet or to an unlimited amount of square footage, depending on the type of construction used. Mr. Webb recommends, and I concur, that we limit the square footage of a group home to 6,000 square feet.

DHEC requirements also state that there must be at least:

100 square feet per person for 1-person bedrooms

80 square feet per person for 2-3 person bedrooms

15 square feet per person for dining rooms

20 square feet per person for activity rooms

1 toilet for every 6 beds

1 hand wash lavatory next to every toilet

1 bath tub or shower for every 8 beds

3 feet between each bed

Finally, the structure would be need to meet the requirements of the 2006 International Building and associated codes for either a Group R-4 or Group 1-2 occupancy classification, depending on the actual use of the building and the physical condition of the occupants.

STATE OF SOUTH CAROLINA COUNTY COUNCIL FOR RICHLAND COUNTY ORDINANCE NO. 12– HR

AN ORDINANCE AMENDING THE RICHLAND COUNTY CODE OF ORDINANCES, CHAPTER 26, LAND DEVELOPMENT; ARTICLE V, ZONING DISTRICTS AND DISTRICT STANDARDS; SECTION 26-141, TABLE OF PERMITTED USES, PERMITTED USES WITH SPECIAL REQUIREMENTS, AND SPECIAL EXCEPTIONS; "RESIDENTIAL USES" OF TABLE 26-V-2.; AND ARTICLE VI, SUPPLEMENTAL USE STANDARDS; SECTION 26-151, PERMITTED USES WITH SPECIAL REQUIREMENTS; SO AS TO PERMIT "GROUP HOMES (10 to 15)" IN THE RU (RURAL DISTRICT), RM-HD (RESIDENTIAL, MULTI-FAMILY - HIGH DENSITY DISTRICT), NC (NEIGHBORHOOD COMMERCIAL DISTRICT), RC (RURAL COMMERCIAL DISTRICT), OI (OFFICE AND INSTITUTIONAL DISTRICT) AND GC (GENERAL COMMERCIAL DISTRICT) WITH SPECIAL REQUIREMENTS.

Pursuant to the authority granted by the Constitution and the General Assembly of the State of South Carolina, BE IT ENACTED BY THE RICHLAND COUNTY COUNCIL:

<u>SECTION I.</u> The Richland County Code of Ordinances; Chapter 26, Land Development; Article V, Zoning Districts and District Standards; Section 26-141, Table of Permitted Uses, Permitted Uses with Special Requirements, and Special Exceptions; "Residential Uses" of Table 26-V-2.; is hereby amended to read as follows:

(ORDINANCE CONTINUES ON NEXT PAGE)

USE TYPES	TROS	RU	RR	RS-E	RS-	RS-	RS-	НМ	RM-	RM-	10	NC	RC	GC	M-1	II	H
Residential Uses																	
Accessory Dwellings		SR	SR	SR	SR	SR	SR		P	P					SR		
Common Area Recreation and Service Facilities		P	P	P	P	P	P	P	P	P	P	P	P	P			
Continued Care Retirement Communities		SE	SE						SR	SR	SR		SR	SR			
Dormitories										P	SE			SE			
Dwellings, Conventional or Modular																	
Multi-Family, Not Otherwise Listed									P	P	P			P			
Single-Family, Detached		P	P	P	P	P	P	P	P	P							
Single-Family, Zero Lot Line, Common						SE	SE		SR	SR	SR			SR			
Single-Family, Zero Lot Line, Parallel				SR	SR	SR	SR		SR	SR	SR						
Two-Family									P	P							
Dwellings, Manufactured Homes on Individual Lots		SR	SR	SR				SR							SE		
Fraternity and Sorority Houses									P	P	P			P			
Group Homes (9 or Less)		SR	SR	SR	SR	SR	SR	SR	SR	SR							
Group Homes (10 or More to 15)		SR								SE SR							
Manufactured Home Parks								SR									
Rooming and Boarding Houses										SE	SE	SE	SE	P			
Special Congregate Facilities											SE			SE			

<u>SECTION II.</u> The Richland County Code of Ordinances; Chapter 26, Land Development; Article VI, Supplemental Use Standards; Section 26-151, Permitted Uses with Special Requirements; Subsection (b), Permitted Uses with Special Requirements Listed by Zoning District; is hereby amended to read as follows:

- (b) *Permitted uses with special requirements listed by zoning district.*
 - (1) Accessory Dwellings (RU, RR, RS-E, RS-LD, RS-MD, RS-HD, M-1)
 - (2) Amusement or Water Parks, Fairgrounds (GC, M-1, LI)
 - (3) Animal Shelters (GC, M-1, LI)
 - (4) Antennas (All Districts)
 - (5) Athletic Fields (TROS, NC, RC)
 - (6) Banks, Finance, and Insurance Offices (NC, RC)
 - (7) Barber Shops, Beauty Salons, and Related Services (RU, RM-MD, RM-HD)
 - (8) Bars and other Drinking Places (RC, GC, M-1, LI)
 - (9) Batting Cages (GC, M-1, LI)
 - (10) Bed and Breakfast Homes/Inns (RU, RR, RM-MD, RM-HD, OI, NC, RC, GC)
 - (11) Beer/Wine/Distilled Alcoholic Beverages (GC)
 - (12) Body Piercing Facilities (GC)
 - (13) Buildings, High-Rise, Four (4) or Five (5) Stories (RM-HD, OI, GC)
 - (14) Bus Shelters/Bus Benches (All Districts)
 - (15) Car and Light Truck Washes- (RC)
 - (16) Cemeteries and Mausoleums (RU, OI, NC, RC, GC, M-1, LI, HI)
 - (17) Continued Care Retirement Communities (RM-MD, RM-HD, OI, RC, GC)
 - (18) Construction, Building, General Contracting, with Outside Storage (M-1, LI)

- (19) Construction, Building, Heavy, with Outside Storage (M-1, LI)
- (20) Construction, Special Trades, with Outside Storage (M-1, LI)
- (21) Country Clubs with Golf Courses (TROS, RU, GC, M-1, LI)
- (22) Day Care, Adult, Home Occupation (5 or fewer) (RU, RR, RS-E, RS-LD, RS-MD, RS-HD, MH, RM-MD, RM-HD, OI, GC)
- (23) Day Care Centers, Adult (RU, OI, NC, RC, GC, M-1)
- (24) Day Care, Child, Family Day Care, Home Occupation (5 or fewer) (RU, RR, RS-E, RS-LD, RS-MD, RS-HD, MH, RM-MD, RM-HD, OI, GC)
- (25) Day Care Centers, Child, Licensed Centers (RU, OI, NC, RC, GC, M-1)
- (26) Drugs and Druggists' Sundries (GC)
- (27) Durable Goods, Not Otherwise Listed (GC)
- (28) Dwellings, Manufactured Homes on Individual Lots (RU, MH)
- (29) Dwellings, Manufactured Homes on Individual Lots (RR, RS-E)
- (30) Dwellings, Single Family, Zero Lot Line, Common and Parallel (Common: RM-MD, RM-HD, OI, GC, M-1; Parallel: RS-E, RS-LD, RS-MD, RS-HD, RM-MD, RM-HD, OI, M-1)
- (31) Electrical Goods (GC)
- (32) Fuel Oil Sales (Non-Automotive) (M-1, HI)
- (33) Furniture and Home Furnishings (GC)
- (34) Golf Courses (TROS, GC, M-1, LI)
- (35) Golf Driving Ranges (Freestanding) (TROS, RC, GC, M-1, LI)
- (36) Go-Cart, Motorcycle, and Similar Small Vehicle Tracks (GC)
- (37) Group Homes (9 or Less) (RU, RR, RS-E, RS-LD, RS-MD, RS-HD, MH, RM-MD, RM-HD)
- (38) Group homes (10 to 15) (RU, RM-HD, OI, NC, RC, GC)

```
(39)(38)Home Occupations - (RU, RR, RS-E, RS-LD, RS-MD, RS-HD, MH,
       RM-MD, RM-HD, OI, NC, RC, GC)
(40)<del>(39)</del>Kennels - (RU, OI, RC, GC, M-1, LI)
(41)(40)Libraries – (RU, RR, RS-E, RS-LD, RS-MD, RS-HD, MH, RM-MD,
       RM-HD)
(42)(41)Lumber and Other Construction Materials – (GC)
(43)(42)Machinery, Equipment and Supplies – (GC)
(44)(43)Manufactured Home Sales – (GC, M-1)
(45)(44)Manufactured Home Parks – (MH, M-1)
(46)(45)Market Showrooms - (GC)
(47)(46)Motor Vehicles, New Parts and Supplies – (GC)
(48)(47)Motor Vehicles, Tires and Tubes – (GC)
(49)(48)Nondurable Goods, Not Otherwise Listed – (GC)
(50)(49)Paints and Varnishes – (GC)
(51)<del>(50)</del>Pet Care Services – (NC, RC)
(52)<del>(51)</del>Petroleum and Coal Products Manufacturing - (HI)
(53)(52)Petroleum and Petroleum Products - (M-1, HI)
(54)(53)Places of Worship – (RU, RR, RM-MD, RM-HD, RC)
(55)(54)Plumbing and Heating Equipment and Supplies – (GC)
(56)(55)Poultry Farms – (RU)
(57)(56)Produce Stands – (RU)
(58)(57)Public or Private Parks- (All Districts)
(59)(58)Public Recreation Facilities - (All Districts)
(60)(59)Radio, Television, and Other Similar Transmitting Towers – (M-1)
```

- (61)(60)Recreational Vehicle Parks and Recreation Camps (RU)
- (62)(61)Rental Centers, With Outside Storage (GC)
- (63)(62)Repair and Maintenance Service, Appliance and Electronics (RC, GC, M-1, LI)
- (64)(63)Research and Development Services (OI)
- (65)(64)Schools, Including Public and Private Schools, Having a Curriculum Similar to Those Given in Public Schools (RU, RR, RS-E, RS-LD, RS-MD, RS-HD, MH, RM-MD, RM-HD)
- (66)(65)Sexually Oriented Businesses (GC, HI)
- (67)(66)Sporting Firearms and Ammunition (GC)
- (68)(67)Swim and Tennis Clubs (TROS)
- (69)(68)Swimming Pools (TROS, RU, RR, RS-E, RS-LD, RS-MD, RS-HD, MH, RM-MD, RM-HD, OI, NC, RC, GC)
- (70)(69)Tobacco and Tobacco Products (GC)
- (71)(70)Utility Substations (All Districts)
- (72)(71)Veterinary Services (Non-Livestock, May Include Totally Enclosed Kennels Operated in Connection with Veterinary Services) (OI, NC)
- (73)(72)Warehouses (General Storage, Enclosed, Not Including Storage of Any Hazardous Materials or Waste as Determined by Any Agency of the Federal, State, or Local Government) (OI, NC, RC, GC)
- (74)(73)Warehouses (Self Storage) (RC, GC, M-1, LI)
- (75)(74)Yard Sales (RU, RR, RS-E, RS-LD, RS-MD, RS-HD, MH, RM-MD, RM-HD, OI, NC, RC, GC)
- (76)(75)Zoos and Botanical Gardens (GC, M-1)

<u>SECTION III.</u> The Richland County Code of Ordinances; Chapter 26, Land Development; Article VI, Supplemental Use Standards; Section 26-151, Permitted Uses with Special Requirements; Subsection (c), Standards; is hereby amended by the insertion of a new paragraph to read as Paragraph "(38) Group homes (10 to 15)", the existing Paragraph (38) is renumbered

to read as Paragraph (39), and all remaining paragraphs are renumbered in appropriate chronological order.

(38) *Group homes (10 to 15).*

- <u>a. Use districts: Residential, Multi-Family, High Density; Office and Institutional; Neighborhood Commercial; Rural Commercial; General Commercial.</u>
 - 1. The gross floor area of the group home shall not exceed five six thousand (5,000) (6,000) square feet.
 - Parking shall not be located in the required front yard,
 except in the General Commercial District.
- b. Use districts: Rural District.
 - 1. Minimum lot size to establish an orphanage shall be one (1) acre.
 - 2. The gross floor area of the group home shall not exceed five six thousand (5,000) (6,000) square feet.
 - 3. Parking shall not be located in the required front yard.
 - 4. No parking space or drive shall be located closer than twenty (20) feet from any road line or property line.

<u>SECTION IV.</u> The Richland County Code of Ordinances; Chapter 26, Land Development; Article VI, Supplemental Use Standards; Section 26-152, Special Exceptions; Subsection (c), Special Exceptions Listed by Zoning District; is hereby amended by the deletion of paragraph (14) in its entirety, and the appropriate renumbering of all remaining paragraphs.

<u>SECTION V.</u> The Richland County Code of Ordinances; Chapter 26, Land Development; Article VI, Supplemental Use Standards; Section 26-152, Special Exceptions; Subsection (d), Standards; is hereby amended by the deletion of paragraph (14) in its entirety, and the appropriate renumbering of all remaining paragraphs.

<u>SECTION VI.</u> <u>Severability</u>. If any section, subsection, or clause of this ordinance shall be deemed to be unconstitutional or otherwise invalid, the validity of the remaining sections, subsections, and clauses shall not be affected thereby.

<u>SECTION VII.</u> <u>Conflicting Ordinances Repealed.</u> All ordinances or parts of ordinances in conflict with the provisions of this ordinance are hereby repealed.

DRAFT - AMENDED

SECTION VIII. Eff. 2012.	<u>ective Date</u> . This ordina	ance shall be enforced from and after
]	RICHLAND COUNTY COUNCIL
	1	BY: Paul Livingston, Chair
ATTEST THIS THE	DAY	
OF	, 2012	
Michelle Onley Assistant Clerk of Co	ouncil	
RICHLAND COUN	ΓΥ ATTORNEY'S OFF	ICE
Approved As To LEO No Opinion Rendered		
Public Hearing: First Reading: Second Reading: Third Reading:	January 24, 2012 (tenta January 24, 2012 (tenta	

STATE OF SOUTH CAROLINA COUNTY COUNCIL FOR RICHLAND COUNTY ORDINANCE NO. 12– HR

AN ORDINANCE AMENDING THE RICHLAND COUNTY CODE OF ORDINANCES, CHAPTER 26, LAND DEVELOPMENT; ARTICLE V, ZONING DISTRICTS AND DISTRICT STANDARDS; SECTION 26-141, TABLE OF PERMITTED USES, PERMITTED USES WITH SPECIAL REQUIREMENTS, AND SPECIAL EXCEPTIONS; "BUSINESS, PROFESSIONAL AND PERSONAL SERVICES" OF TABLE 26-V-2.; AND ARTICLE VI, SUPPLEMENTAL USE STANDARDS; SECTION 26-151, PERMITTED USES WITH SPECIAL REQUIREMENTS; SO AS TO PERMIT "REPAIR AND MAINTENANCE SERVICES, AUTOMOBILE, MAJOR" IN THE GC (GENERAL COMMERCIAL DISTRICT), WITH SPECIAL REQUIREMENTS.

Pursuant to the authority granted by the Constitution and the General Assembly of the State of South Carolina, BE IT ENACTED BY THE RICHLAND COUNTY COUNCIL:

<u>SECTION I.</u> The Richland County Code of Ordinances; Chapter 26, Land Development; Article V, Zoning Districts and District Standards; Section 26-141, Table of Permitted Uses, Permitted Uses with Special Requirements, and Special Exceptions; "Business, Professional and Personal Services" of Table 26-V-2.; is hereby amended to read as follows:

(ORDINANCE CONTINUES ON NEXT PAGE)

USE TYPES	TROS	RU	RR	RS-E	RS-	RS-	RS-	HM	RM-	RM-	0	NC	RC	GC	M-1	L1	H
					LD	MD	HD		MD	HD							
Business, Professional and Personal																	
Services																	
Accounting, Tax Preparation,											d	P	P	P	P	P	
Bookeeping, and Payroll Services																	
Advertising, Public Relations, and											q	P	P	P	P		
Related Agencies																	
Automatic Teller Machines											q	P	P	Р	P	P	P
Automobile Parking (Commercial)											d	P	P	P	P	P	P
Automobile Rental or Leasing														P	P	P	P
Automobile Towing, Not Including													P	P	P	P	P
Storage																	
Automobile Towing, Including Storage															P	P	P
Services																	
Banks, Finance, and Insurance Offices											P	SR	SR	P	P	P	
Barber Shops, Beauty Salons, and		SR							SR	SR	P	P	P	P	P	P	
Related Services																	
Bed and Breakfast Homes/Inns		SR	SR						SR	SR	SR	SR	SR	SR			
Body Piercing Facilities														SR			
Building Maintenance Services, Not														P	P	P	P
Otherwise Listed																	
Car and Light Truck Washes (See also													SR	P	P	P	P
Truck Washes)																	
Carpet and Upholstery Cleaning Services														P	P	P	P
Computer Systems Design and Related											P	P	P	P	P	P	P
Services																	
Clothing Alterations/Repairs; Footwear Repairs											P	P	P	P	P		
Construction, Building, General															SR	SR	P
Contracting, with Outside Storage																	
Construction, Building, General Contracting, without Outside Storage											P	P	P	P	P	P	P
Contracting, without Outside Storage																	

Heavy, with Outside	IISE TYPES	TROS	RI	RR	RS-E	RS-	RS.	RS-	HM	RM-	RM-	01		RC	GC		LI	H
SX SX SX SX SX SX SX SX		((į	LD	MD	HD		MD	HD	((((,		-
SR S	Construction, Heavy, with Outside															SR	SR	P
SR S	Storage																	
SR SR SR SR SR SR SR SR	Construction, Heavy, without Outside															P	P	P
SR SR ONT- ONT- ONT- ONT- ONT- ONT- ONT- ONT-	Storage																	
	Construction, Special Trades, with															SR	SR	P
P P P P P P P P P P	Outside Storage																	
Non-	Construction, Special Trades, without											P	P	P	P	P	P	P
	Outside Storage																	
1	Employment Services											P	P	P	P	P	P	
SR S	Engineering, Architectural, and Related											P	P	P	P	P	P	
P P P P P P P P P P	Exterminating and Pest Control Services													P	P	P	P	
P P P P P P P P P P	Funeral Homes and Services											P	P	P	P	P	P	
SR S	Furniture Repair Shops and Upholstery													P	P	P	P	P
SR SR P	Hotels and Motels													P	P	P	P	
SR SR <td< td=""><td>Janitorial Services</td><td></td><td></td><td></td><td></td><td></td><td></td><td></td><td></td><td></td><td></td><td></td><td></td><td>P</td><td>P</td><td>P</td><td>P</td><td>P</td></td<>	Janitorial Services													P	P	P	P	P
001- 001-	Kennels		SR									SR		SR	SR	SR	SR	
Oñ- Oñ- Oñ- Oñ- Oñ- Oñ- Oñ- Oñ-	Landscape and Horticultural Services		P												P	P	P	
On- P	Laundromats, Coin Operated												P	P	P	P	P	
38 P	Laundry and Dry Cleaning Services, Non-											P	P	P	P	P	P	P
28 P	Coin Operated																	
28 P	Legal Services (Law Offices, Etc.)											P	P	P	P	P		
98 P	Linen and Uniform Supply														P	P	P	P
38 —	Locksmith Shops												P	P	P	P		
ratories	Management, Scientific, and Technical											P	P	P	P	P	P	
ratories P<	Consulting Services											t	,	1	,	,		
ratories P P P P P P P P P P P P P P P P P P P	Massage Therapists											P	P	P	P	P		
ratories	Medical/Health Care Offices											P	P	P	P	P		
t P P P P	Medical, Dental, or Related Laboratories											P	P	P	P	P	P	
P P P	Motion Picture Production/Sound														P	P	P	
	Recording											,	,	,	,	,	3	
SVATIANCE, A TO CHARACTE AND A ALBORNA	Office Administrative and Support Services, Not Otherwise Listed											P	Þ	P	Þ	P	P	<u> </u>

USE TYPES	TROS	RU	RR	RS-E	RS-	RS-	RS-	НМ	RM-	RM-	10	NC	RC	GC	M-1	1.1	IH
Packaging and Labeling Services											P	P	P	P	P	P	P
Pet Care Services (Excluding Veterinary											P	SR	SR	P	P	P	
Offices and Kennels)																	
Photocopying and Duplicating Services											P	P	P	P	P	P	P
Photofinishing Laboratories											P	P	P	P	P	P	P
Photography Studios											P	P	P	P	P		
Picture Framing Shops											P	P	P	P	P		
Professional, Scientific, and Technical											P	P	P	P	P	P	
Services, Not Otherwise Listed																	
Publishing Industries														P	P	P	P
Real Estate and Leasing Offices											P	P	P	P	P		
Recreational Vehicle Parks and		SR															
Rental Centers, with Outside Storage														SR	P	P	P
Rental Centers, without Outside Storage													P	P	P	P	P
Repair and Maintenance Services,													SR	SR	SR	SR	P
Appliance and Electronics																<u> </u>	
Repair and Maintenance Services, Automobile, Maior														SR	P	P	P
Repair and Maintenance Services,													P	P	P	P	P
Automobile, Minor																	
Repair and Maintenance Services, Boat															P		P
and Commercial Trucks, Large																	
Repair and Maintenance Services, Boat															P	P	P
and Commercial Trucks, Small																	
Repair and Maintenance Services,															P	P	P
Commercial and Industrial Equipment																	
Repair and Maintenance Services, Home														P	P	P	
and Garden Equipment																	
Repair and Maintenance Services,												P	P	P	P	P	
Personal and Household Goods																	

Weight Reducing Centers	Watch and Jewelry Repair Shops	Services)	Operated in Connection with Veterinary	May Include Totally Enclosed Kennels	Veterinary Services (Non-Livestock,	Vending Machine Operators	Truck (Medium and Heavy) Washes	Otherwise Listed	Traveler Accommodations, Not	or Other Vehicles)	Travel Agencies (without Tour Buses	Tire Recapping	Theaters, Motion Picture, Drive-Ins	Drive-Ins	Theaters, Motion Picture, Other Than	Theaters, Live Performances	Taxidermists	Tattoo Facilities	Tanning Salons	Septic Tank Services	Security and Related Services	Research and Development Services	Electronics	Television, Radio, or Other Consumer	Repair and Maintenance Services,		USE TYPES
																											TROS
																											RU
																											RR
																											RS-E
																										LD	RS-
																										MD	RS-
																										HD	RS-
																											HM
																										MD	RM-
																										HD	RM-
P	P				SR						P											SR					10
P	P				SR						P				SE				P						P		NC
P	P				P				P		P		SE		P		P		P	P					P		RC
P	P				P		P		P		P		SE		P	P	P	P	P		P	P			P		GC
P	P				P	P	P		P		P	P	P		P	P	P		P	P	P	P			P		M-1
					P	P	P						SE		P		P				P	P			P		II
						P	P					P								P		P					H

<u>SECTION II.</u> The Richland County Code of Ordinances; Chapter 26, Land Development; Article VI, Supplemental Use Standards; Section 26-151, Permitted Uses with Special Requirements; Subsection (b), Permitted Uses with Special Requirements Listed by Zoning District; is hereby amended to read as follows:

- (b) *Permitted uses with special requirements listed by zoning district.*
 - (1) Accessory Dwellings (RU, RR, RS-E, RS-LD, RS-MD, RS-HD, M-1)
 - (2) Amusement or Water Parks, Fairgrounds (GC, M-1, LI)
 - (3) Animal Shelters (GC, M-1, LI)
 - (4) Antennas (All Districts)
 - (5) Athletic Fields (TROS, NC, RC)
 - (6) Banks, Finance, and Insurance Offices (NC, RC)
 - (7) Barber Shops, Beauty Salons, and Related Services (RU, RM-MD, RM-HD)
 - (8) Bars and other Drinking Places (RC, GC, M-1, LI)
 - (9) Batting Cages (GC, M-1, LI)
 - (10) Bed and Breakfast Homes/Inns (RU, RR, RM-MD, RM-HD, OI, NC, RC, GC)
 - (11) Beer/Wine/Distilled Alcoholic Beverages (GC)
 - (12) Body Piercing Facilities (GC)
 - (13) Buildings, High-Rise, Four (4) or Five (5) Stories (RM-HD, OI, GC)
 - (14) Bus Shelters/Bus Benches (All Districts)
 - (15) Car and Light Truck Washes- (RC)
 - (16) Cemeteries and Mausoleums (RU, OI, NC, RC, GC, M-1, LI, HI)
 - (17) Continued Care Retirement Communities (RM-MD, RM-HD, OI, RC, GC)
 - (18) Construction, Building, General Contracting, with Outside Storage (M-1, LI)

- (19) Construction, Building, Heavy, with Outside Storage (M-1, LI)
- (20) Construction, Special Trades, with Outside Storage (M-1, LI)
- (21) Country Clubs with Golf Courses (TROS, RU, GC, M-1, LI)
- (22) Day Care, Adult, Home Occupation (5 or fewer) (RU, RR, RS-E, RS-LD, RS-MD, RS-HD, MH, RM-MD, RM-HD, OI, GC)
- (23) Day Care Centers, Adult (RU, OI, NC, RC, GC, M-1)
- (24) Day Care, Child, Family Day Care, Home Occupation (5 or fewer) (RU, RR, RS-E, RS-LD, RS-MD, RS-HD, MH, RM-MD, RM-HD, OI, GC)
- (25) Day Care Centers, Child, Licensed Centers (RU, OI, NC, RC, GC, M-1)
- (26) Drugs and Druggists' Sundries (GC)
- (27) Durable Goods, Not Otherwise Listed (GC)
- (28) Dwellings, Manufactured Homes on Individual Lots (RU, MH)
- (29) Dwellings, Manufactured Homes on Individual Lots (RR, RS-E)
- (30) Dwellings, Single Family, Zero Lot Line, Common and Parallel (Common: RM-MD, RM-HD, OI, GC, M-1; Parallel: RS-E, RS-LD, RS-MD, RS-HD, RM-MD, RM-HD, OI, M-1)
- (31) Electrical Goods (GC)
- (32) Fuel Oil Sales (Non-Automotive) (M-1, HI)
- (33) Furniture and Home Furnishings (GC)
- (34) Golf Courses (TROS, GC, M-1, LI)
- (35) Golf Driving Ranges (Freestanding) (TROS, RC, GC, M-1, LI)
- (36) Go-Cart, Motorcycle, and Similar Small Vehicle Tracks (GC)
- (37) Group Homes (9 or Less) (RU, RR, RS-E, RS-LD, RS-MD, RS-HD, MH, RM-MD, RM-HD)
- (38) Group homes (10 to 15) (RU, RM-HD, OI, NC, RC, GC)

```
(39)(38)Home Occupations - (RU, RR, RS-E, RS-LD, RS-MD, RS-HD, MH,
       RM-MD, RM-HD, OI, NC, RC, GC)
(40)<del>(39)</del>Kennels - (RU, OI, RC, GC, M-1, LI)
(41)(40)Libraries – (RU, RR, RS-E, RS-LD, RS-MD, RS-HD, MH, RM-MD,
       RM-HD)
(42)(41)Lumber and Other Construction Materials – (GC)
(43)(42)Machinery, Equipment and Supplies – (GC)
(44)(43)Manufactured Home Sales – (GC, M-1)
(45)(44)Manufactured Home Parks – (MH, M-1)
(46)(45)Market Showrooms - (GC)
(47)(46)Motor Vehicles, New Parts and Supplies – (GC)
(48)(47)Motor Vehicles, Tires and Tubes – (GC)
(49)(48)Nondurable Goods, Not Otherwise Listed – (GC)
(50)(49)Paints and Varnishes – (GC)
(51)<del>(50)</del>Pet Care Services – (NC, RC)
(52)<del>(51)</del>Petroleum and Coal Products Manufacturing - (HI)
(53)(52)Petroleum and Petroleum Products - (M-1, HI)
(54)(53)Places of Worship – (RU, RR, RM-MD, RM-HD, RC)
(55)(54)Plumbing and Heating Equipment and Supplies – (GC)
(56)(55)Poultry Farms – (RU)
(57)(56)Produce Stands – (RU)
```

(58)(57)Public or Private Parks- (All Districts)

(59)(58)Public Recreation Facilities - (All Districts)

(60)(59)Radio, Television, and Other Similar Transmitting Towers – (M-1)

- (61)(60)Recreational Vehicle Parks and Recreation Camps (RU)
- (62)(61)Rental Centers, With Outside Storage (GC)
- (63) Repair and Maintenance Services, Automobile, Major
- (64)(63)Repair and Maintenance Service, Appliance and Electronics (RC, GC, M-1, LI)
- (65)(64)Research and Development Services (OI)
- (66)(65)Schools, Including Public and Private Schools, Having a Curriculum Similar to Those Given in Public Schools (RU, RR, RS-E, RS-LD, RS-MD, RS-HD, MH, RM-MD, RM-HD)
- (67)(66)Sexually Oriented Businesses (GC, HI)
- (68)(67)Sporting Firearms and Ammunition (GC)
- (69)(68)Swim and Tennis Clubs (TROS)
- (70)(69)Swimming Pools (TROS, RU, RR, RS-E, RS-LD, RS-MD, RS-HD, MH, RM-MD, RM-HD, OI, NC, RC, GC)
- (71)(70)Tobacco and Tobacco Products (GC)
- (72)(71)Utility Substations (All Districts)
- (73)(72)Veterinary Services (Non-Livestock, May Include Totally Enclosed Kennels Operated in Connection with Veterinary Services) (OI, NC)
- (74)(73)Warehouses (General Storage, Enclosed, Not Including Storage of Any Hazardous Materials or Waste as Determined by Any Agency of the Federal, State, or Local Government) (OI, NC, RC, GC)
- (75)(74)Warehouses (Self Storage) (RC, GC, M-1, LI)
- (<u>76)</u>(75)Yard Sales (RU, RR, RS-E, RS-LD, RS-MD, RS-HD, MH, RM-MD, RM-HD, OI, NC, RC, GC)
- (77)(76)Zoos and Botanical Gardens (GC, M-1)
- <u>SECTION III.</u> The Richland County Code of Ordinances; Chapter 26, Land Development; Article VI, Supplemental Use Standards; Section 26-151, Permitted Uses with Special Requirements; Subsection (c), Standards; is hereby amended by the insertion of a new paragraph

to read as Paragraph "(63) Repair and Maintenance Services, Automobile, Major; the existing Paragraph (63) is renumbered to read as Paragraph (64), and all remaining paragraphs are renumbered in appropriate chronological order.

(63) Repair and Maintenance Services, Automobile, Major

- Use districts: General Commercial.
- Vehicles shall be either stored inside enclosed structures or screened by solid walls, opaque fences, dense evergreen shrubbery or the like so that they are not visible from any public road or from the ground level of adjacent property used for residential or office purposes.
- Vehicle parts and equipment shall be stored inside enclosed structures.
- Any required front or secondary front yard shall not be used for storage.
- The side and rear yard setback for storage areas shall be at least twenty-five (25) feet from property lines.
- Operations associated with the business shall not be conducted outside of the building(s).

SECTION IV. Severability. If any section, subsection, or clause of this ordinance shall be deemed to be unconstitutional or otherwise invalid, the validity of the remaining sections, subsections, and clauses shall not be affected thereby.

SECTION V. Conflicting Ordinances Repealed. All ordinances or parts of ordinances in conflict with the provisions of this ordinance are hereby repealed.

SECTION VI. Effective Date. This ordinance shall be enforced from and after

2012.	
	RICHLAND COUNTY COUNCIL
	BY: Paul Livingston, Chair
ATTEST THIS THE DAY	
OF, 2012	

Michalla Onlay

Michelle Onley Clerk of Council

RICHLAND COUNTY ATTORNEY'S OFFICE

Approved As To LEGAL Form Only No Opinion Rendered As To Content

Public Hearing: January 24, 2012 (tentative) First Reading: January 24, 2012 (tentative)

Second Reading: Third Reading: